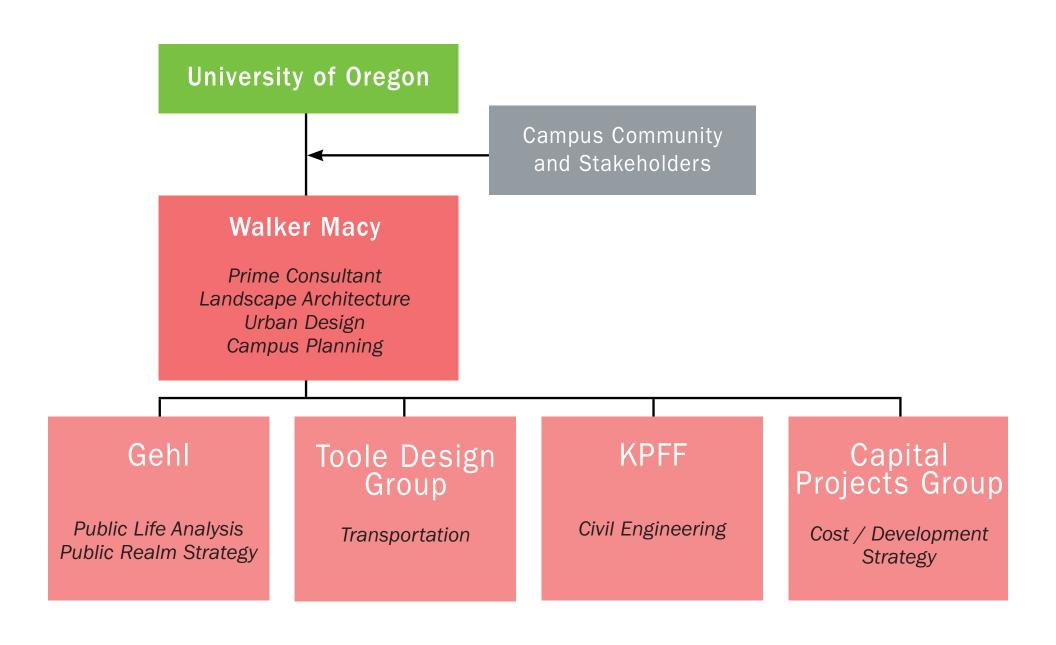
### 13TH AVENUE CONCEPTUAL DESIGN

Advisory Group Meeting 1

#### **TEAM ORGANIZATION**

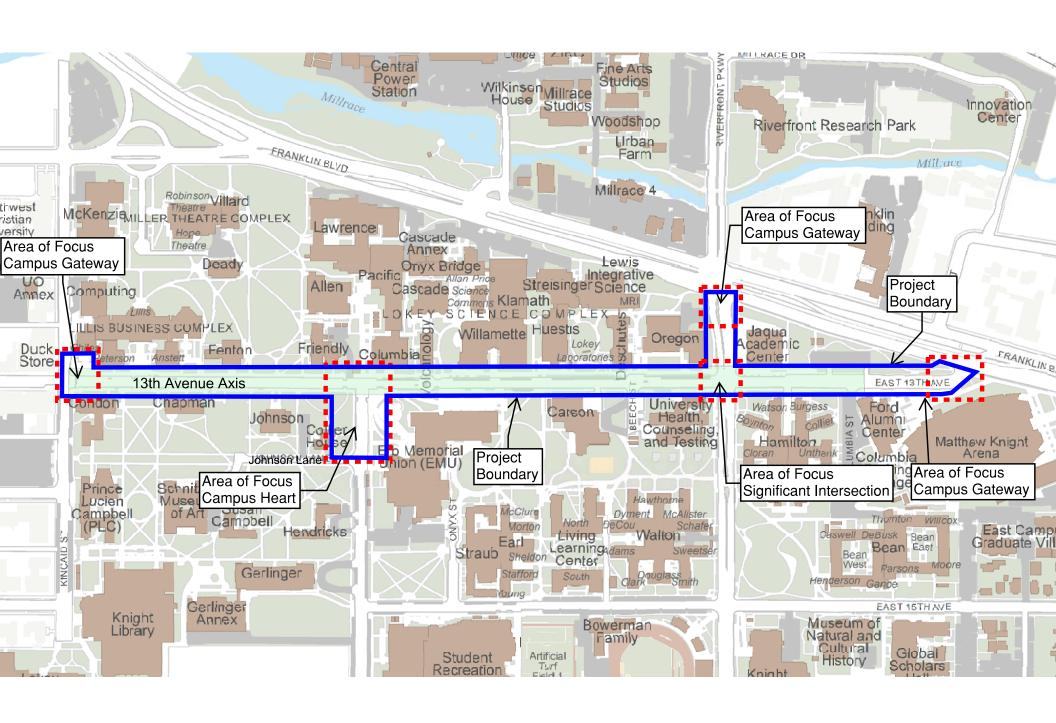


### **PROJECT OVERVIEW**


#### PROJECT GOALS (FROM RFQ)

- Redefine visual character and experience.
- Create a unique and unified axis.
- Engage the campus community.
- Accomodate a range of uses.
- Prioritize pedestrian and bike circulation.
- Promote universal access.
- Implement sustainable design strategies.

#### **PROJECT AREA**



#### **CAMPUS PLANS**







### **OPEN SPACES**

Quads, Axes, Promenades, Greens



#### **ICONIC BUILDINGS**






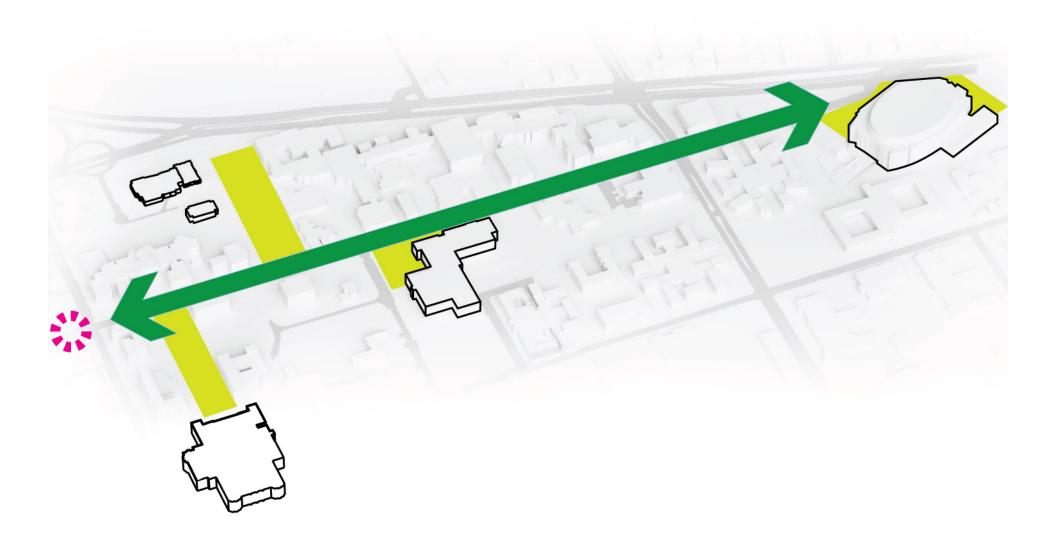





#### **ICONIC OPEN SPACES**



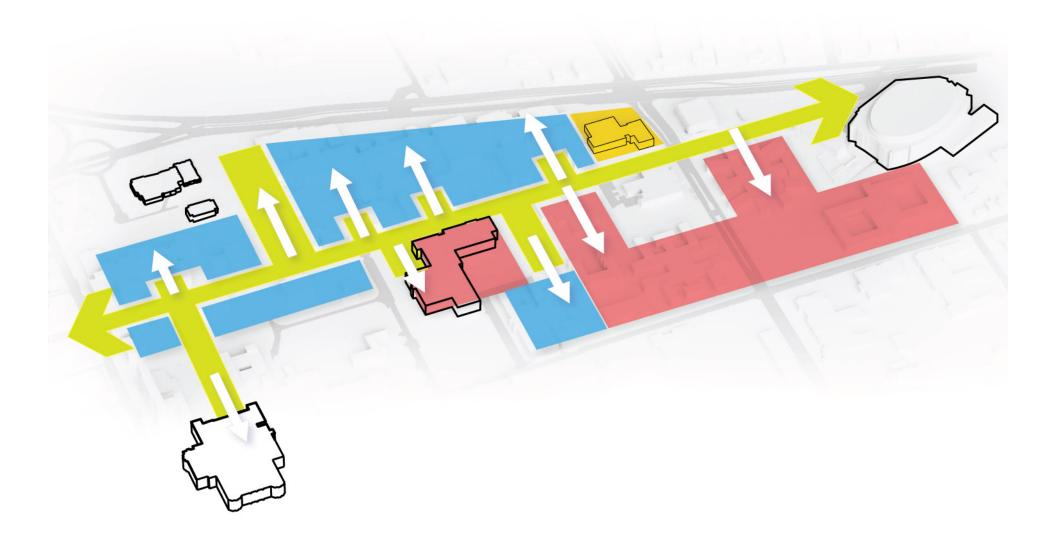
### **AXIS**



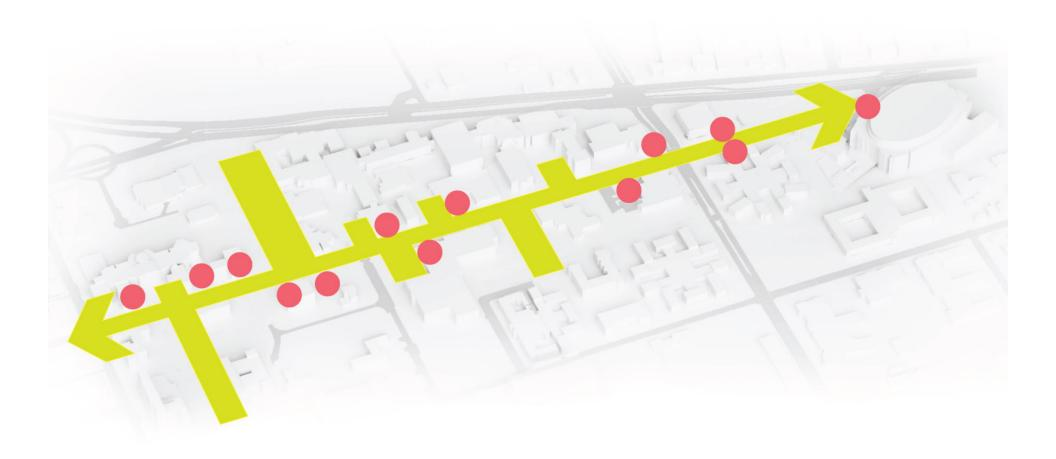
### **EXISTING CONDITION**



### **CONNECTIONS**



### **MOMENTS**



#### **13TH AVE CHARACTER**



#### **13TH AVE CHARACTER**



### **EXISTING CONDITION**




#### **13TH AVE CHARACTER**



#### **13TH AVE CHARACTER**



### **EXISTING CONDITION**




#### **13TH AVE CHARACTER**




# **IDENTITY**

#### **PEDESTRIAN ENVIRONMENT**



#### **CONSISTENT MATERIALS**




#### **REPETITIVE ELEMENTS**



#### **MAIN GATEWAY**



#### **ACTIVITY NODES**




## **SOCIAL LIFE**

#### **CONVERSATIONS**




#### **MEETING SPOTS**




#### **EATING**



#### **PEOPLE-WATCHING**



#### **RELAXING**




#### **FLEXIBILITY FOR EVENTS**



#### **FLEXIBILITY FOR EVENTS**




#### **FLEXIBILITY FOR EVENTS**



## **LEARNING**

# **OUTDOOR CLASSROOMS**




### **MEETING AREAS**



# **PLACES TO STUDY**



# **QUIET MOMENTS**

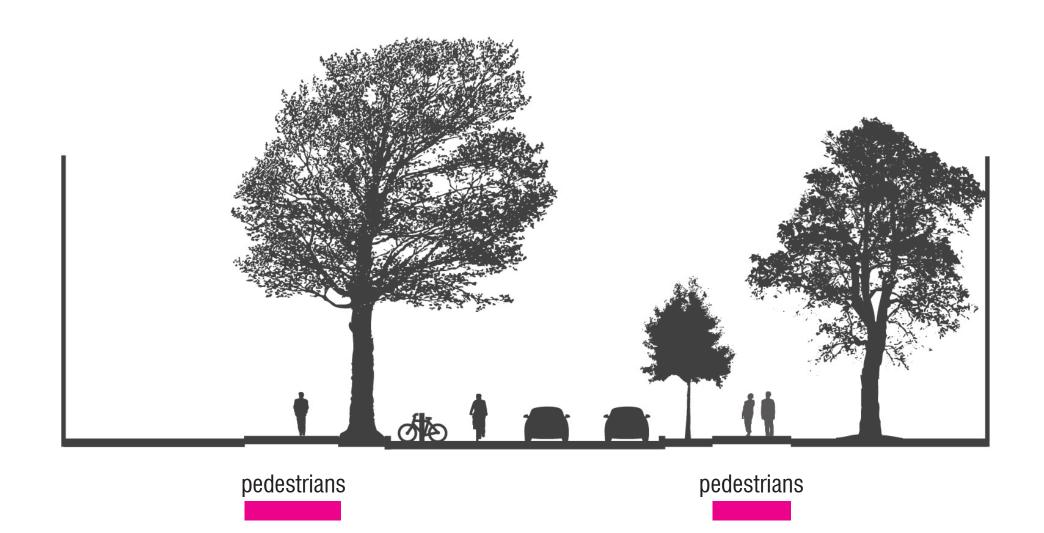


# **MULTI-MODAL PLANNING**

# The highest priority is given to:

- 1. emergency vehicles, followed by:
- 2. pedestrians and people with disabilities,
- 3. bicyclists,
- 4. public transportation,
- 5. service vehicles,
- 6. car pools,
- 7. motorcycles,
- 8. scooters, and, lastly,
- 9. personal cars.

### **USE OF SPACE**




### **SHARED SPACE**




### **SHARED SPACE**



# **LANES**



# **LANES**








UO 13th Avenue







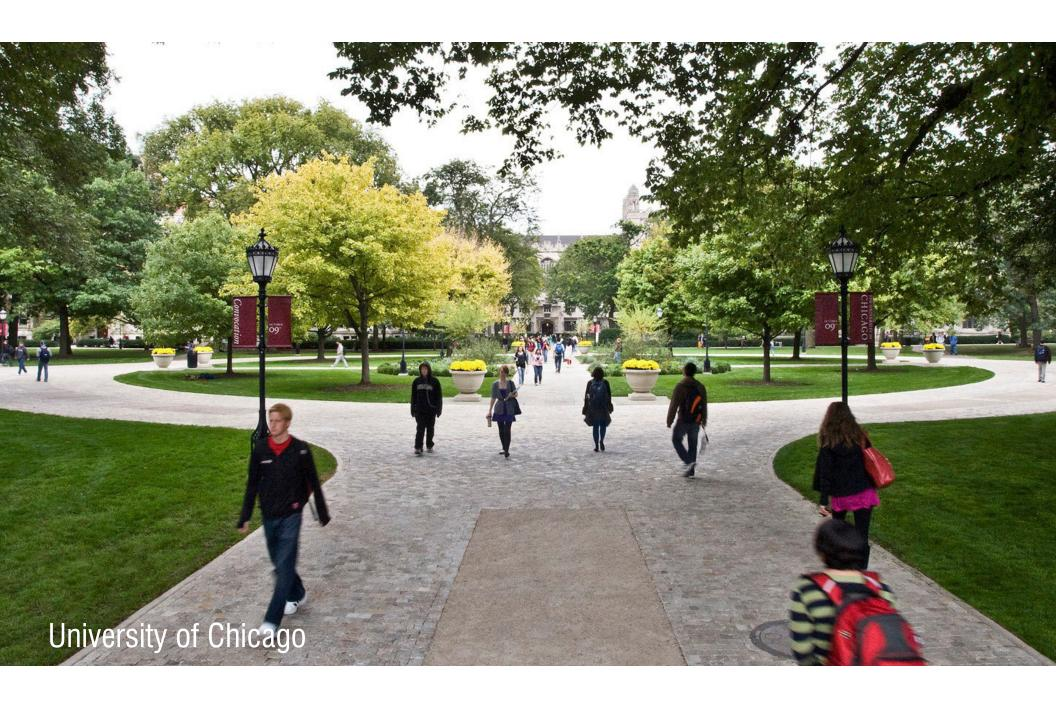


#### **EMERGING OPTIONS**



# SUSTAINABLE DEVELOPMENT


### **TREE PLACES**



# **TREE PLACES**




### **STORMWATER**



#### **STORMWATER**



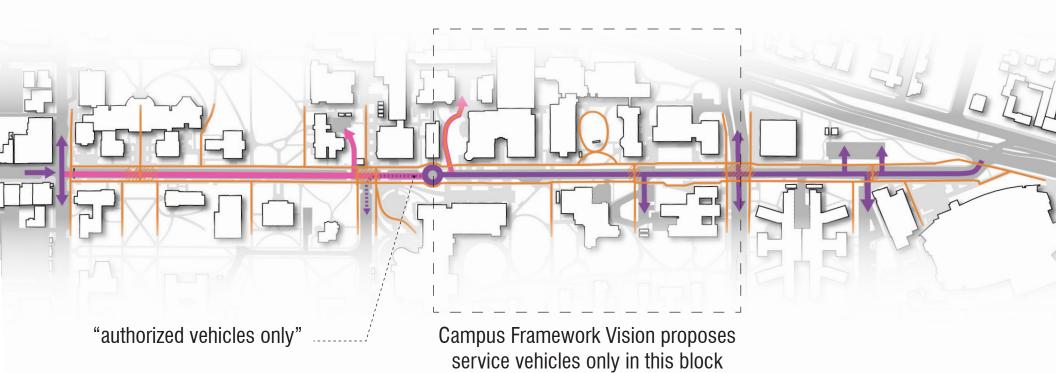
### **STORMWATER**



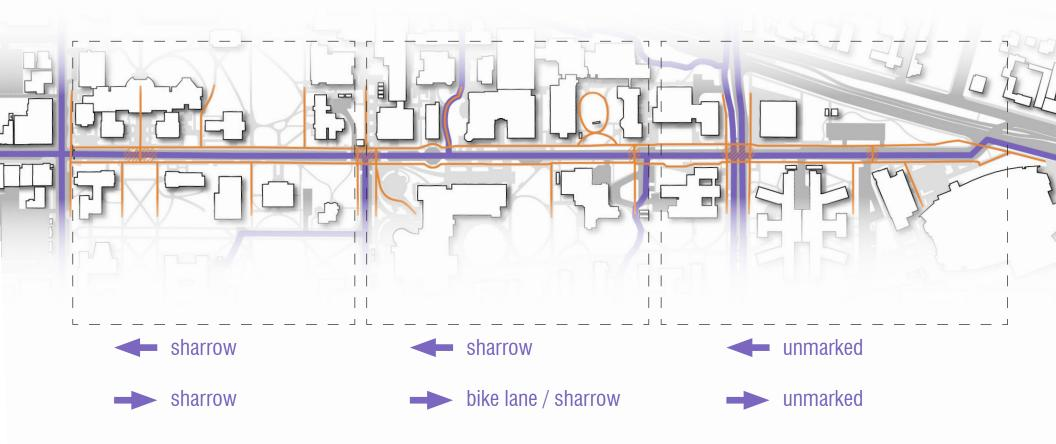
# **EXISTING CONDITIONS**

- circulation and interactions
- trees
- service access
- development sites
- utility infrastructure

# **EXISTING CAR, SERVICE, & PEDESTRIAN ROUTES**



### **EXISTING BIKE & PEDESTRIAN ROUTES**



# **EXISTING CONDITIONS SERVICE ACCESS**



# **EXISTING CONDITIONS**

### **TREES**



#### **EXISTING CONDITIONS**

### **FUTURE DEVELOPMENT SITES** per Campus Physical Framework Vision, 2012

