
# Campus Plan Amendments



# Public Hearing - Agenda



# Summary of Land Use and Campus Processes Related to University Land North of Franklin Blvd

2018 - 2019

2012 - 2014

January 2020

#### Completed Planning Future Projects - Campus Planning Process CP RRP NC **FIELD** ID **AMENDMENT FVP** SITE BUILD DESIGN STUDY CUP CUP NEED University of Oregon University of Campus Plan University of City of Eugene Site selection City of Eugene Identify Need and Schematic Design Construct project Riverfront Oregon Campus North Campus Oregon Campus Planning amendment for **Funding** Campus Planning Conditional Use Recreation Field Committee action Research Park Physical Committee action university land north Conditional Use Permit **Location Options** Framework Vision of Franklin Boulevard Study Permit Project To be determined Expired 2012 2016 - 2018 Begin 2020

#### **Process**

2-18-2020 CPC Meeting 1
2-25-2020 Academic Leadership Team Meeting
2-26-2020 E-update sent to CUP mailing list
3-6-2020 CPC Meeting 2
3-9-2020 Open House (EMU Lobby)
4-2-2020 Chiefs of Staff Meeting
5-29-2020 CPC Meeting 3

#### **COVID / SUMMER BREAK**

10-2-2020 CPC Meeting 4 10-9-2020 Public Hearing I

Public Hearing notice sent

10-13-2020 CPC Meeting 5

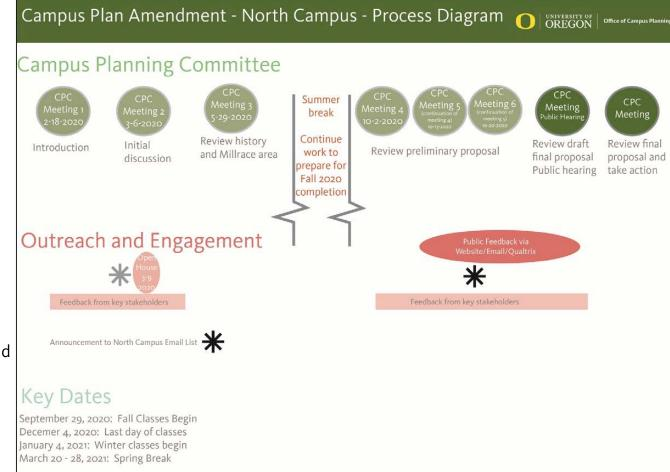
10-14-2020 E-update sent to CUP mailing list

10-20-2020 CPC Meeting 6

10-26-2020 Public Hearing notice in Daily Emerald

11-4-2020 Around the O article

11-10-2020 CPC Meeting 7 / Public Hearing





### Summary of Changes

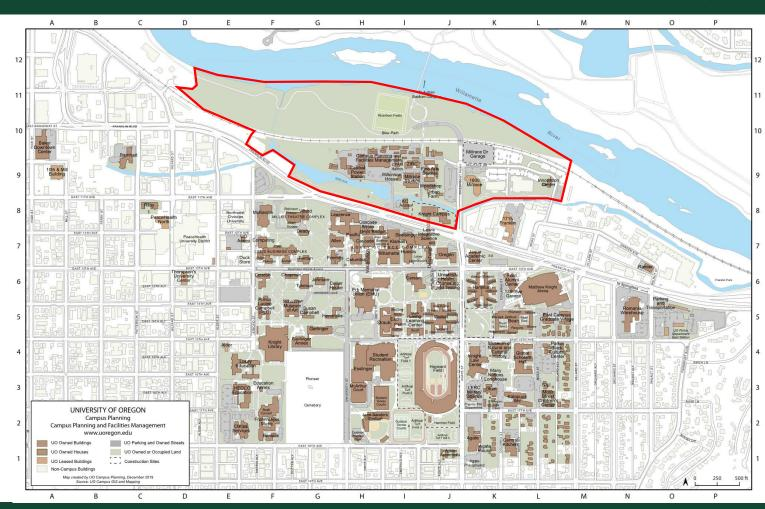
Final Draft incorporates changes, since 10/2, in response to feedback primarily related to:

- Clarifying the importance and location of the circulation network (pedestrian, bike, and service routes).
- Clarifying that proposals in the Willamette Design Area must be consistent with the Conditional Use Permit, which enables several land uses, and be responsive to university needs which may not be easily accommodated at other locations.
- Addressing potential impacts to urban farm activities.
- Recognizing the need to coordinate with City of Eugene Transportation System Plan, especially when developing the portion of the Willamette Design Area west of the Millrace outfall.
- Emphasizing the importance of addressing safety in the Millrace Design Area.

Campus Plan Amendment November 10, 2020

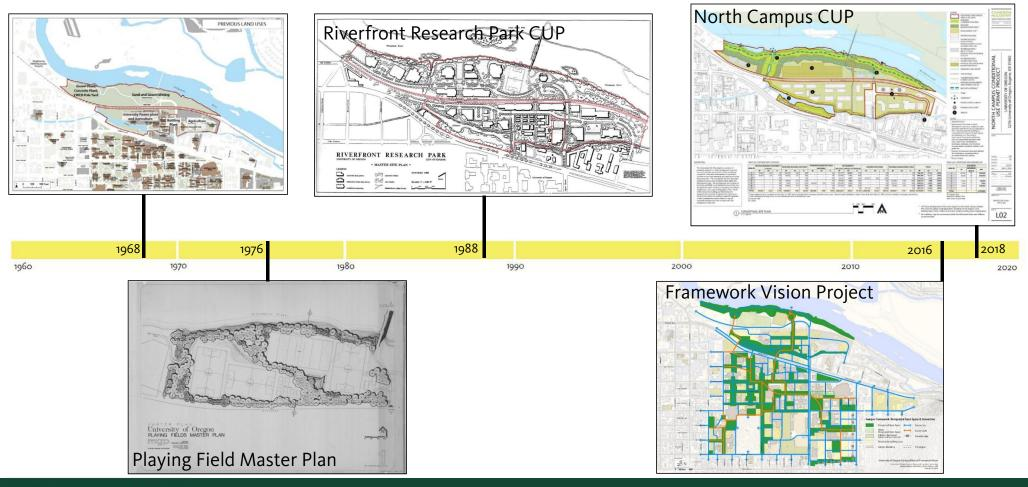
# Amendment Area

Amendment includes university land north of Franklin Boulevard





# History





Office of Campus Planning

# History - CUP Feedback and Engagement

#### Internal (UO)

- May 5, 2016: Scoping Phase Campus Planning Committee May 16, 2016: Scoping Phase - Campus Planning Committee August 4, 2016: Scoping Phase - College of Design Faculty/Landscape Focus October 26, 2016: Scoping Phase- PE & REC, Club Sports October 11, 2016: Scoping Phase - Office of Vice President for Research and Innovation October 27, 2016: Scoping Phase- Presentation to College of Design Faculty July 6, 2017: Outdoor Program Focus Group July 6, 2017: Physical Education and Recreation Focus Group July 12, 2017: Ecology Focus Group July 26, 2017: Ecology Focus Group August 29, 2017: Combined Focus Groups (Ecology/Physical Education and Recreation/Outdoor Program) September 6, 2017: Art Department/Product Design/Urban Farm September 14, 2017: Campus Planning and Facilities Management Units October 9, 2017: Office of Vice President for Research and Innovation October 10, 2017: Campus Planning Committee Meeting October 17, 2017: Campus Planning and Facilities Management Units
  October 19, 2017: Combined Focus Groups (Ecology/Physical Education and Recreation/Outdoor Program/Members from Community Stakeholder Group) October 27, 2017: Campus Planning Committee Meeting November 8, 2017: Community Open House November 8, 2017: Neighborhood Meeting November 28, 2017: Campus Planning Committee Review December 2017: Space Advisory Group December 11, 2017: UO Executive Leadership Team January 11, 2018: Community Open House January 11, 2018: Neighborhood Meeting February 14, 2018: University Senate Meeting February 23, 2018: Student Recreation Center Student Advisory Board Meeting May & June 2018: Follow-up meetings with interested or concerned Faculty. Students, and Staff External (Community)
- August 9, 2017: Community Stakeholder Group
  September 13, 2017: Community Stakeholder Group
  October 12, 2017: City Active Transportation Committee
  October 19, 2017: City Active Transportation Committee
  October 19, 2017: City Hanning and Development
  November 2, 2017: Stakeholder Group)
  November 2, 2017: City Planning and Development
  November 8, 2017: ITD Board Meeting
  November 8, 2017: River Districts Fall Meeting
  November 8, 2017: New Districts Fall Meeting
  November 8, 2017: Meighborhood Meeting
  December 6, 2017: Fairmount Neighborhood Association
  January 15, 2018: City Planning and Development
  January 11, 2018: Community Open House
  January 11, 2018: New Districts Meeting
  January 11, 2018: New Districts Meeting

January & February 2018: Meetings with City executive leadership and elected officials April 6, 2018: Chamber of Commerce Local Government Affairs Council June 14, 2018: Williamette RiverKeeper (Eugene/Springfield)



June 20, 2018: McKenzie River Trust June 20, 2018: Whilamut Natural Area CPC

June 2, 2016: Scoping Phase – Community Meeting Oct 24, 2016: Scoping Phase – City Planning and Development

Map 1: University of Oregon Campus

**Boundaries** 

Map 3: Designated Open Spaces

Map 4: Pathways

Add "Natural Areas" as new type of Designated Open Space

Map 5: Design Areas

Table 2: Design Area Development

**Densities** 

Design Area Special Conditions – Willamette Design Area



Map 1: University of Oregon Campus Boundaries

Map 3: Designated Open Spaces

Map 4: Pathways

Add "Natural Areas" as new type of Designated Open Space

Map 5: Design Areas

Table 2: Design Area Development Densities

Design Area Special Conditions – Willamette Design Area



**Proposed Official Campus Boundary** 



Map 1: University of Oregon Campus Boundaries

Map 3: Designated Open Spaces

Map 4: Pathways

Add "Natural Areas" as new type of Designated Open Space

Map 5: Design Areas

Table 2: Design Area Development Densities

Design Area Special Conditions – Willamette Design Area



Proposed Open-space Framework



Map 1: University of Oregon Campus Boundaries

Map 3: Designated Open Spaces

#### Map 4: Pathways

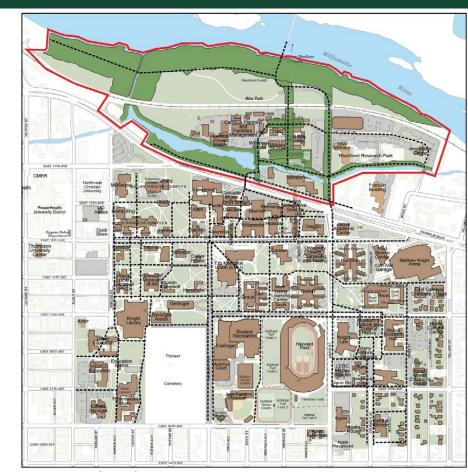
Add "Natural Areas" as new type of Designated Open Space

Map 5: Design Areas

Table 2: Design Area Development Densities

Design Area Special Conditions –

Willamette Design Area



Proposed Pathways Diagram



Map 1: University of Oregon Campus Boundaries

Map 3: Designated Open Spaces

Map 4: Pathways

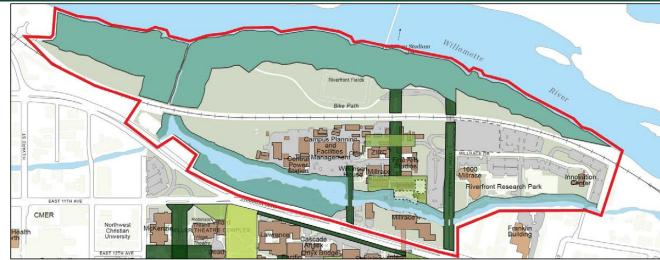
Add "Natural Areas" as new type of Designated Open Space

Map 5: Design Areas

Table 2: Design Area Development Densities

Design Area Special Conditions – Willamette Design Area

Design Area Special Conditions – Millrace Design Area



Open-space Framework by Type

#### **NATURAL AREAS**

Natural Areas are open spaces dedicated to preserving and restoring natural habitat and promoting ecological functions, while providing opportunities to learn about and engage with natural systems. Examples of opportunities to engage include outdoor instruction and research, stewardship, walking and bicycling, and other activities associated with being in nature (e.g., personal paddle craft, bird watching, art, etc.). Their form, and often topography, is irregular and typically defined by waterways and adjacent riparian and upland areas. Pathways are typically informal in configuration and need to balance safe access with consideration for ecological impacts. Native plants, which support a wide variety of wildlife, in particular endangered or threatened species, will be prioritized. Unlike other open space types, adjacent development does not play a prominent role in the definition of the open space's form. Adjacent development should be designed with particular attention to views of, and connections to, Natural Areas. Adjacent light spillover into the open space should be minimized as much as practicable.

Map 1: University of Oregon Campus Boundaries

Map 3: Designated Open Spaces

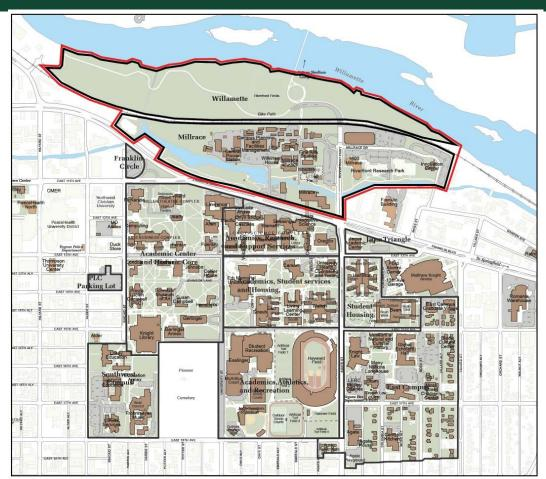
Map 4: Pathways

Add "Natural Areas" as new type of Designated Open Space

Map 5: Design Areas

Table 2: Design Area Development Densities

Design Area Special Conditions – Willamette Design Area



Proposed Design Areas



Map 1: University of Oregon Campus Boundaries

Map 3: Designated Open Spaces

Map 4: Pathways

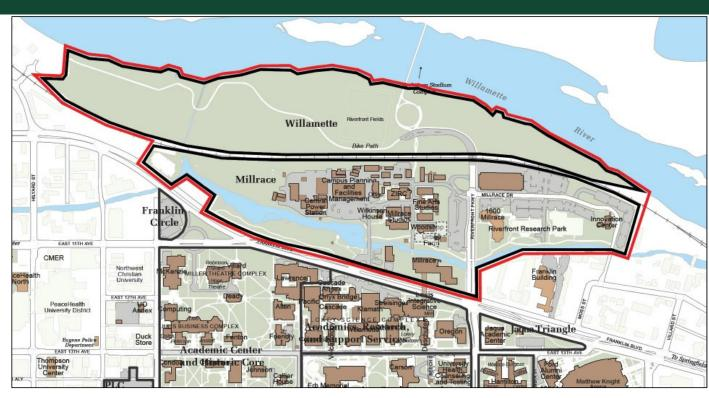
Add "Natural Areas" as new type of Designated Open Space

Map 5: Design Areas

Table 2: Design Area Development Densities

Design Area Special Conditions – Willamette Design Area

Design Area Special Conditions – Millrace Design Area



#### Millrace Design Area

- Proposed Building Coverage = 22%
- Floor Area Ration = 0.83

#### Willamette Design Area

- Proposed Building Coverage = 4%
- Floor Area Ratio: 0.11

Map 1: University of Oregon Campus Boundaries

Map 3: Designated Open Spaces

Map 4: Pathways

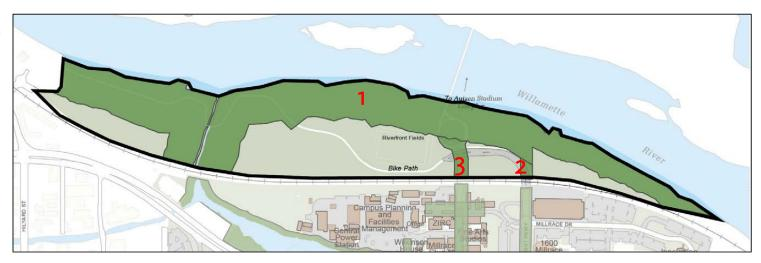
Add "Natural Areas" as new type of Designated Open Space

Map 5: Design Areas

Table 2: Design Area Development Densities

Design Area Special Conditions – Willamette Design Area

Design Area Special Conditions – Millrace Design Area



#### Willamette Design Area Designated Open Spaces

- 1. Willamette Natural Area
- 2. Riverfront Parkway Axis
- 3. Riverwalk Axis

Map 1: University of Oregon Campus Boundaries

Map 3: Designated Open Spaces

Map 4: Pathways

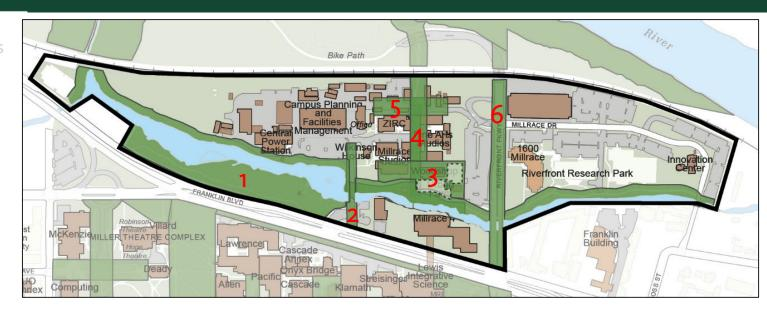
Add "Natural Areas" as new type of Designated Open Space

Map 5: Design Areas

Table 2: Design Area Development Densities

Design Area Special Conditions – Willamette Design Area

Design Area Special Conditions – Millrace Design Area



#### Millrace Design Area Designated Open Spaces

- Millrace Natural Area
- 2. Onyx Axis
- a. Millrace Green
- 4. Riverwalk Axis
- 5. North Green
- 6. Riverfront Parkway Axis

#### Feedback

