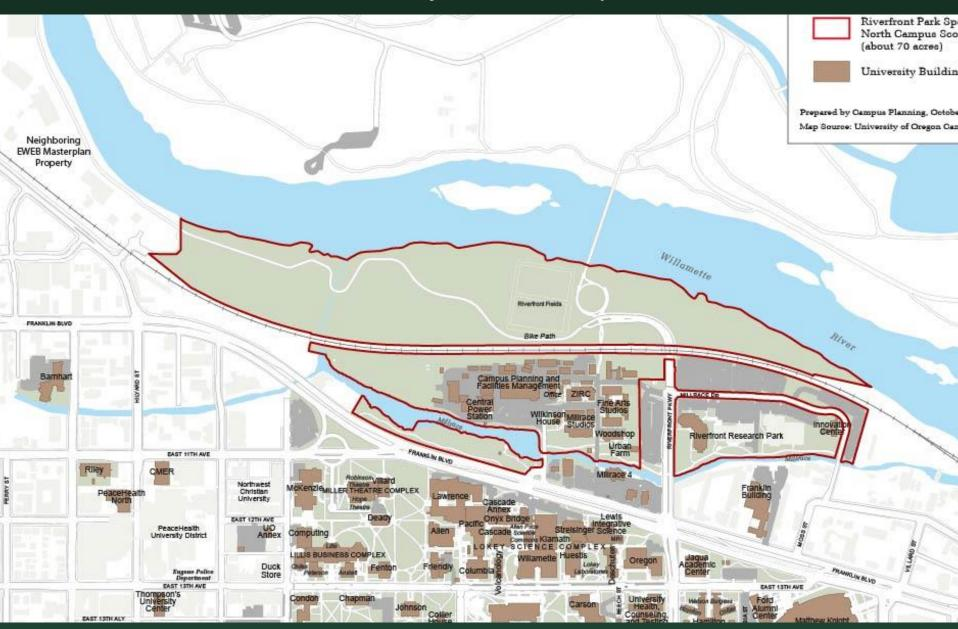
UO North Campus Conditional Use Permit Project

Project Overview and Background
November 2017

Campus Planning, CPFM

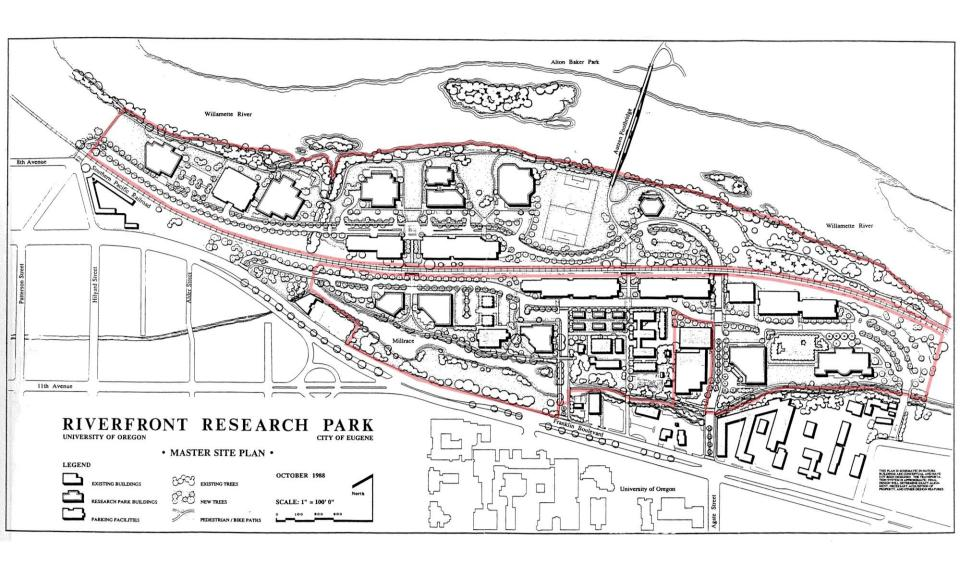


Project Boundary

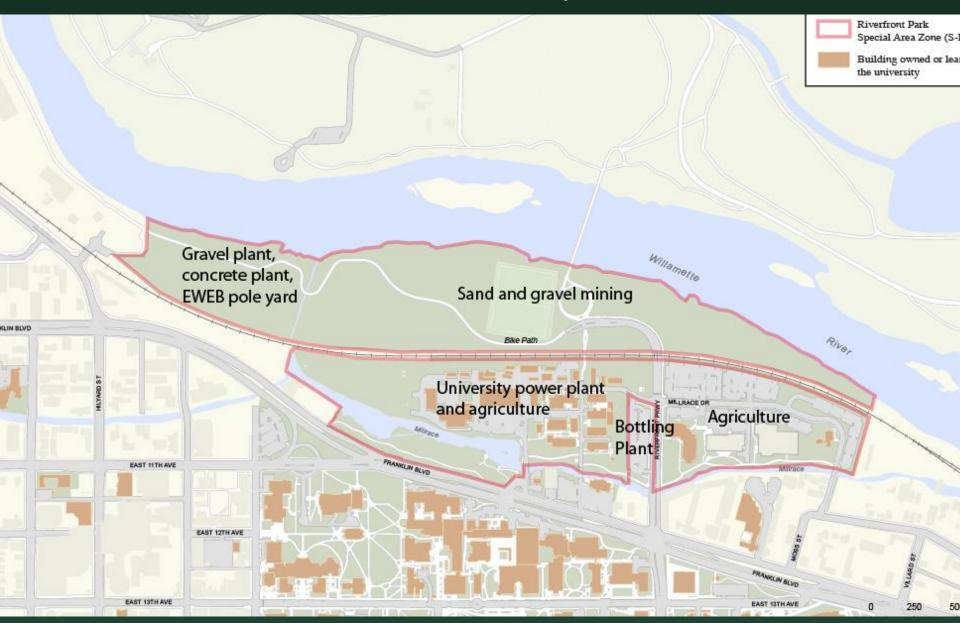




Previous Conditional Use Permit: 1988 to 2012



Site History



Statement of Need



Why the University Needs a New Conditional Use Permit for North Campus

The previous conditional use permit expired, and the Framework Vision Project concluded that:

- North Campus is needed for future university buildings and year-round recreation fields.
- UO can accommodate growth on land it already owns while preserving the beauty and functionality of campus by locating many of the new facilities in North Campus.

If not resolved:

The university will be forced to:

- Locate new buildings in places that are inappropriate for those building types;
- Build in neighboring areas with potential negative impacts to neighbors;
- Further spread university uses off-campus;
- Have constrained options for surge or replacement space;
- Be in a situation where areas of North Campus continue to be unsafe and an eyesore; and
- Remain isolated from the Willamette River, the UO's most underappreciated natural asset. Connecting to the river will open opportunities for research, teaching outdoors, recreation, improving the ecology of the river's edge, and improving pedestrian and bicycle connectivity.

This Project



Project Purpose

The purpose of the North Campus Conditional Use Permit project is to complete a land use application package that will be approved by the City so that the university may develop its land for its needs as opportunities arise. (For example, opportunities related to research, academics, or the improvement of open space)



Permitted Uses (see City Code, section 9.3710 for full text)

- Primary uses:
 - University uses
 - Research park uses
 - Conference facilities/meeting rooms
- Manufacturing (related to primary use)
- Accessory and supporting uses
- Interim uses



What is this project?

This project is a:

- A technical step to implement recommendations of the Framework Vision Project
- A process necessary for gaining land use approval from the City
 - Master site plan for S-RP zone
 - Conceptual study (north of tracks) to inform master site plan
 - Land use application package
 - Community engagement and feedback

This project is <u>not</u> a:

- Master plan (Campus Plan)
- Design project (Future Capital Projects)
- Space allocation process (Space Advisory Group)

FRAMEWORK VISION **PROJECT** Third party study to create a comprehensive physical framework vision of open spaces and buildings to inform decisions on growth and change while preserving the beauty and functionality of campus. Not a formally adopted document. **Amendment North Campus Conditional Use Permit** to the Campus Plan Broad land use and development Specific development guidelines and identification of opportunities concepts with the goal of meeting the land use code requirements. and constraints, including establishment of open space framework.

Conditional Use Permit – General Submittal Requirements for North Campus

- Narrative
- Plan Set:
 - Existing Conditions/Site Survey
 - Master Site Plan:
 - Proposed building areas and landscape areas;
 - Required and proposed building setbacks;
 - Height and bulk of proposed development;
 - Delineation of significant natural features;
 - Proposed riparian protection and enhancement areas;
 - Proposed uses;
 - Proposed transportation access points and circulation; and
 - Conceptual utilities plan.
- Riparian Assessment and Management Plan
- Utilities Report
- Lighting Study for Recreation Field Lighting
- Trip Generation Study
- Other Required Documentation

Project Timeline

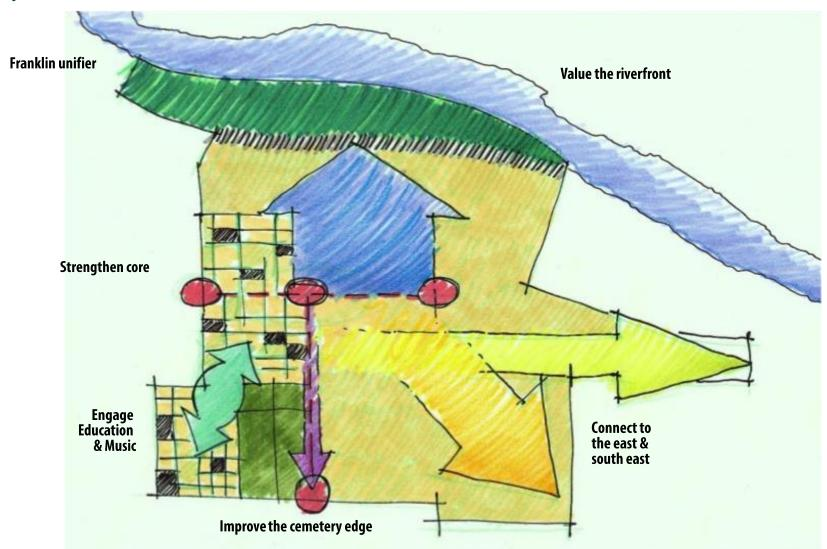
- Jul Oct '17: Conceptual Study, Master Site Plan Development, Stakeholder Input
- Nov '17: Draft Master Site Plan Complete
 - Community Feedback and Information Sharing
 - Public Open House and Neighborhoods Meeting
 - Campus Planning Committee Review
- Dec '18: Finalize Master Site Plan and Land Use Package
- Jan '18: Submit Land Use Package to City
- Jun Jul '18 (anticipated): Conditional Use Permit Hearing (City of Eugene Hearings Official)



Framework Vision Project

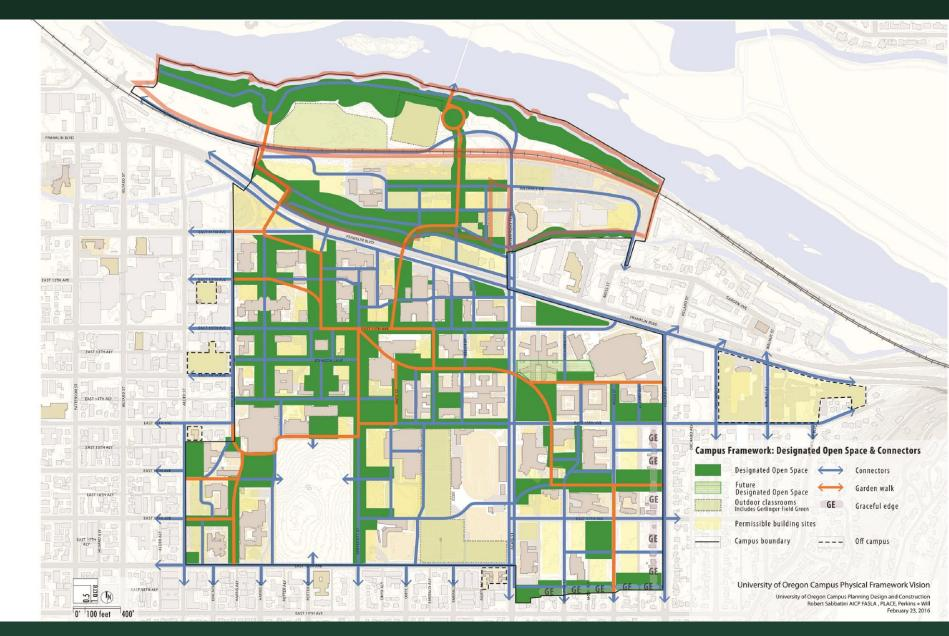
Framework Vision Project: Major Concepts

Analysis



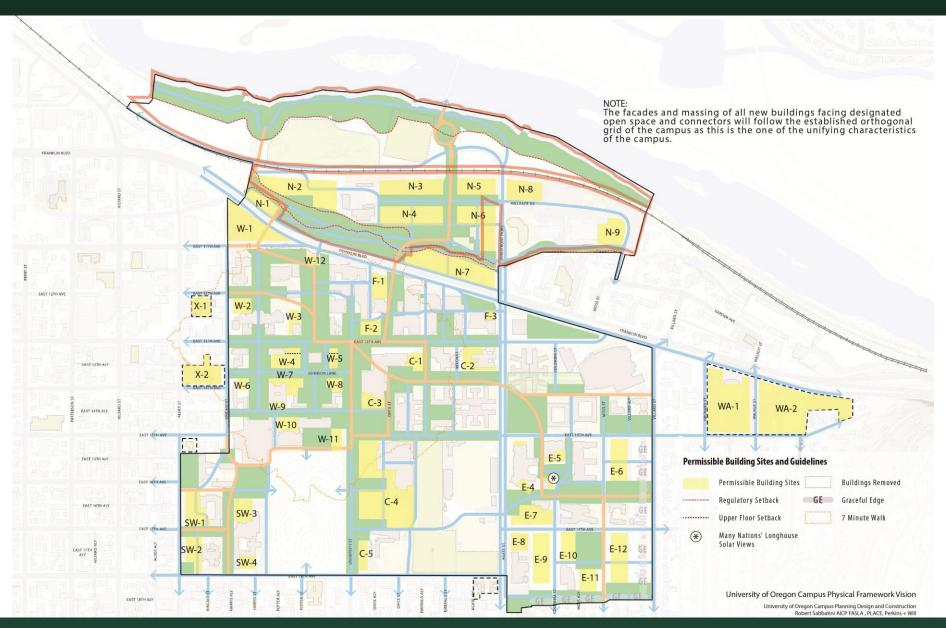


Framework Vision Project: Proposed Open Space Framework



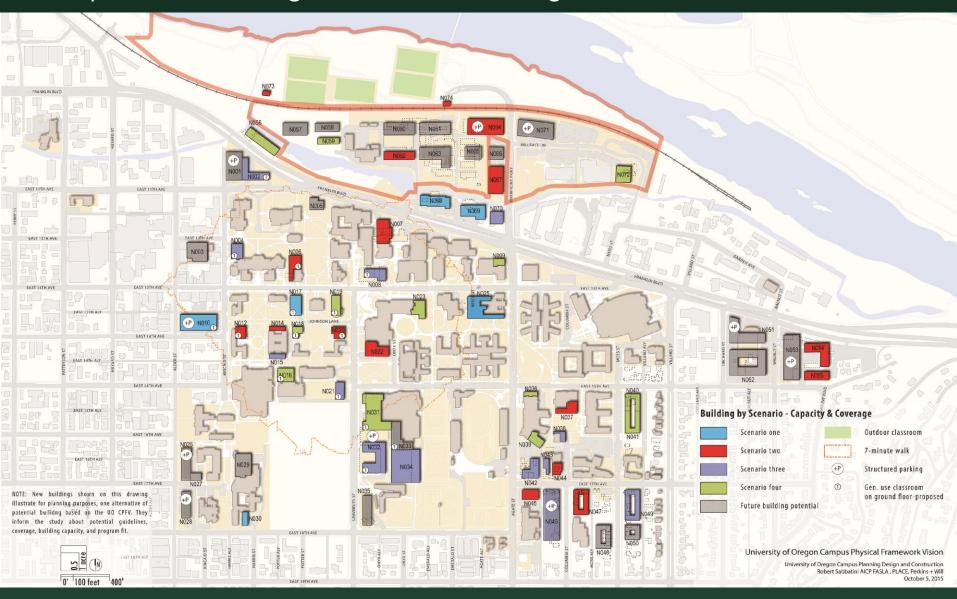


Framework Vision Project: Proposed Building Sites



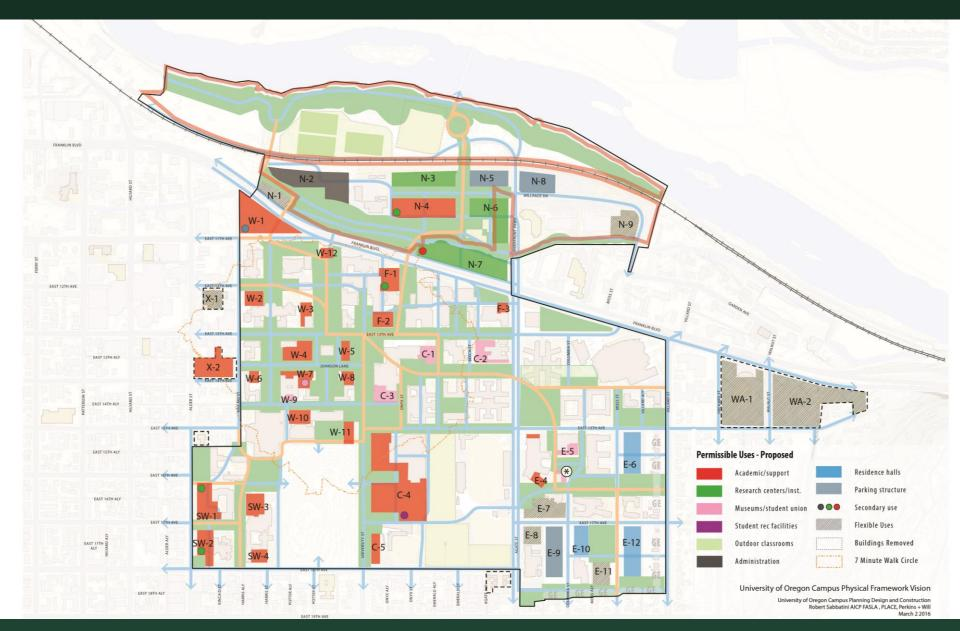


Framework Vision Project: Proposed new buildings based on enrollment growth scenarios



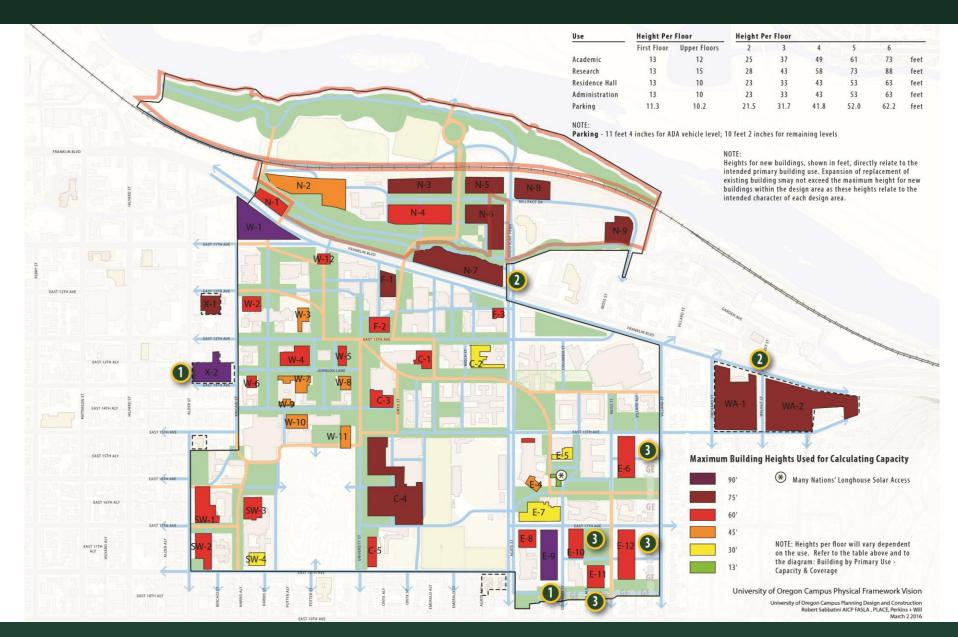


Framework Vision Project: Proposed Uses





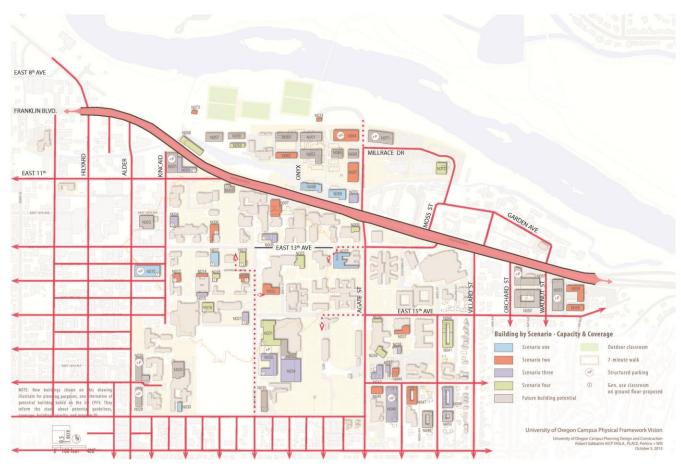
Framework Vision Project: Proposed Heights





Framework Vision Project: Proposed Vehicle Access

A-10



BUILDING SCENARIOS

The following diagrams identify building program by scenario.

The diagram on this page provides a complete picture of the potential building program.
"Future Building Potential," identified as "Flexible Use" in Chapter 3, Guidelines, indicates surplus capacity beyond what is needed for Scenario Four, the last scenario. This offers alternative locations when the university studies permissible building sites to meet a specific building program need.

KEY | Proposed Vehicle Access

Private Vehicles

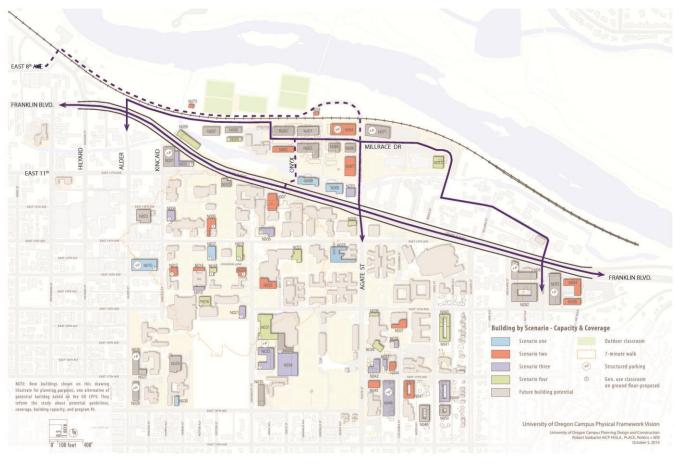
• • • • Managed Access

UNIVERSITY OF OREGON CAMPUS PHYSICAL FRAMEWORK VISION APPENDIX A: COVERAGE AND CAPACITY



Framework Vision Project: Proposed Service Vehicle Access for North Campus

A-10



BUILDING SCENARIOS

The following diagrams identify building program by scenario.

The diagram on this page provides a complete picture of the potential building program.
"Future Building Potential," identified as "Flexible Use" in Chapter 3, Guidelines, indicates surplus capacity beyond what is needed for Scenario Four, the last scenario. This offers alternative locations when the university studies permissible building sites to meet a specific building program need.

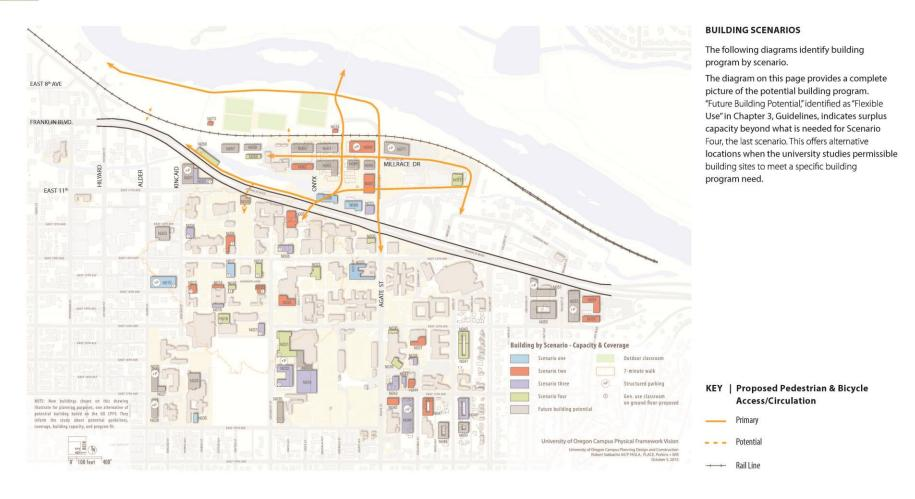
KEY | Proposed Service Vehicle Access

- Heavy & Light Service Vehicles
- - Light Service Vehicles Only
- ----- Rail Line

UNIVERSITY OF OREGON CAMPUS PHYSICAL FRAMEWORK VISION APPENDIX A: COVERAGE AND CAPACITY

Framework Vision Project: Proposed Pedestrian and Bicycle Access for North Campus

A-10



UNIVERSITY OF OREGON CAMPUS PHYSICAL FRAMEWORK VISION APPENDIX A: COVERAGE AND CAPACITY



Framework Vision Project: Illustrative of Proposed Open Spaces and Buildings



Conceptual Study for Riverfront Area (North of Tracks)



Key Issues/Ideas

Connectivity:

- To downtown, campus, and across Franklin Blvd
- Emergency and service access

Bicycle & Pedestrian:

Realignment of existing path

Riparian Restoration:

 Areas of ecological and geologic sensitivity (River's edge, Millrace outfall, fossils, seasonal wetlands/vernal pools, Oak savannah)

River access:

- Small boat launch
- Beach access



Discussed at stakeholder meetings (continued)

Safety:

- Bike path lighting
- Active uses

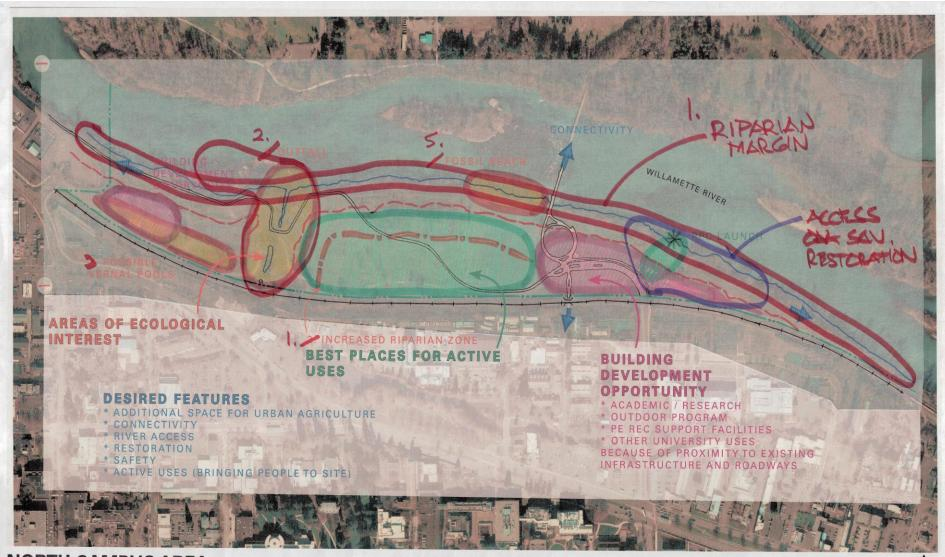
Athletic Fields for Physical Education:

- Additional fields and support facilities
- Year-round access
- Lighting
- Public access

Other University Uses

• Examples include: Outdoor Program, research greenhouses, urban agriculture, outdoor research, outdoor classrooms, and academic or research buildings



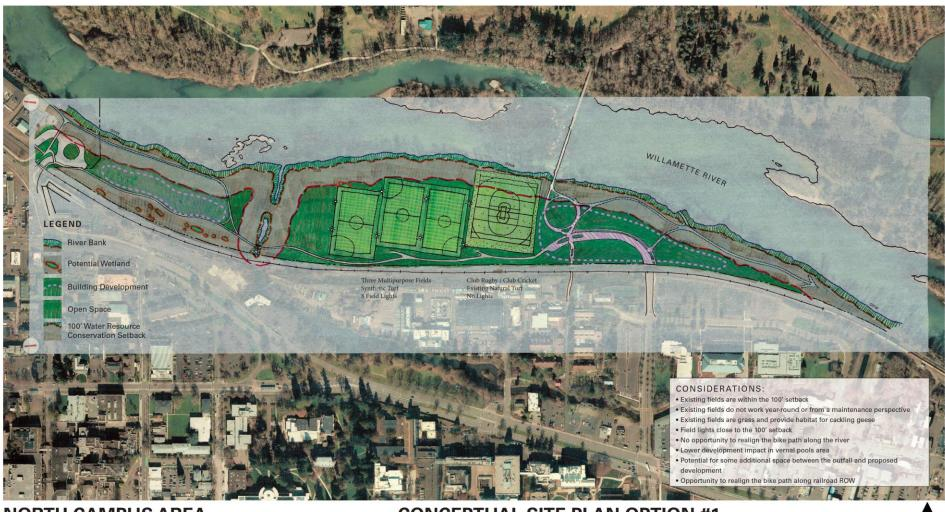


NORTH CAMPUS CONDITIONAL USE PERMIT PROJECT

WHAT WE HEARD



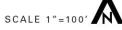




NORTH CAMPUS CONDITIONAL USE PERMIT PROJECT

CONCEPTUAL SITE PLAN OPTION #1

EXISTING FIELDS + THREE NEW FIELDS



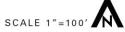




NORTH CAMPUS CONDITIONAL USE PERMIT PROJECT

CONCEPTUAL SITE PLAN OPTION #2

FIVE NEW FIELDS



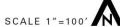




NORTH CAMPUS CONDITIONAL USE PERMIT PROJECT

CONCEPTUAL SITE PLAN OPTION #3

FIVE NEW FIELDS (NO RUGBY FIELD)





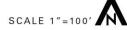




NORTH CAMPUS CONDITIONAL USE PERMIT PROJECT

CONCEPTUAL SITE PLAN OPTION #4

FOUR NEW FIELDS



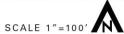




NORTH CAMPUS CONDITIONAL USE PERMIT PROJECT

CONCEPTUAL SITE PLAN OPTION #5

FOUR NEW FIELDS





Basis for Proposed Development South of Tracks



Framework Vision Project Concept for Area South of Tracks (to be further studied and refined)



OREGON UNIVERSITY OF

NORTH CAMPUS

and cros

Project Information:

http://cpfm.uoregon.edu/north-campus-conditional-use-permit

Contact Emily Eng:

- eeng@uoregon.edu
- (541) 346-5606